

### Item 1: Draft Blue Green Network Plan

**SESSION TYPE:** Workshop

### **PURPOSE/DESIRED OUTCOME:**

#### Purpose:

- 1. Ensure the Wānaka Upper Clutha Community Board are informed of the process to date.
- 2. Present the draft Blue Green Network Plan.

### Workshop:

To share and take feedback on the draft Blue Green Network Plan, to introduce the Kāi Tahu Blue Green Network, and to discuss future implementation methods.

### **DATE/TIME:**

Tuesday, 20 February 2025 at 11.00am

#### **TIME BREAKDOWN:**

Presentation: 15 minutes

Workshop/Discussion: 15 minutes

#### Prepared by:

Name: Jeannie Galavazi

**Title:** Principal Parks Planner

4 February 2025

flatavari

### **Reviewed and Authorised by:**

Name: Ken Bailey

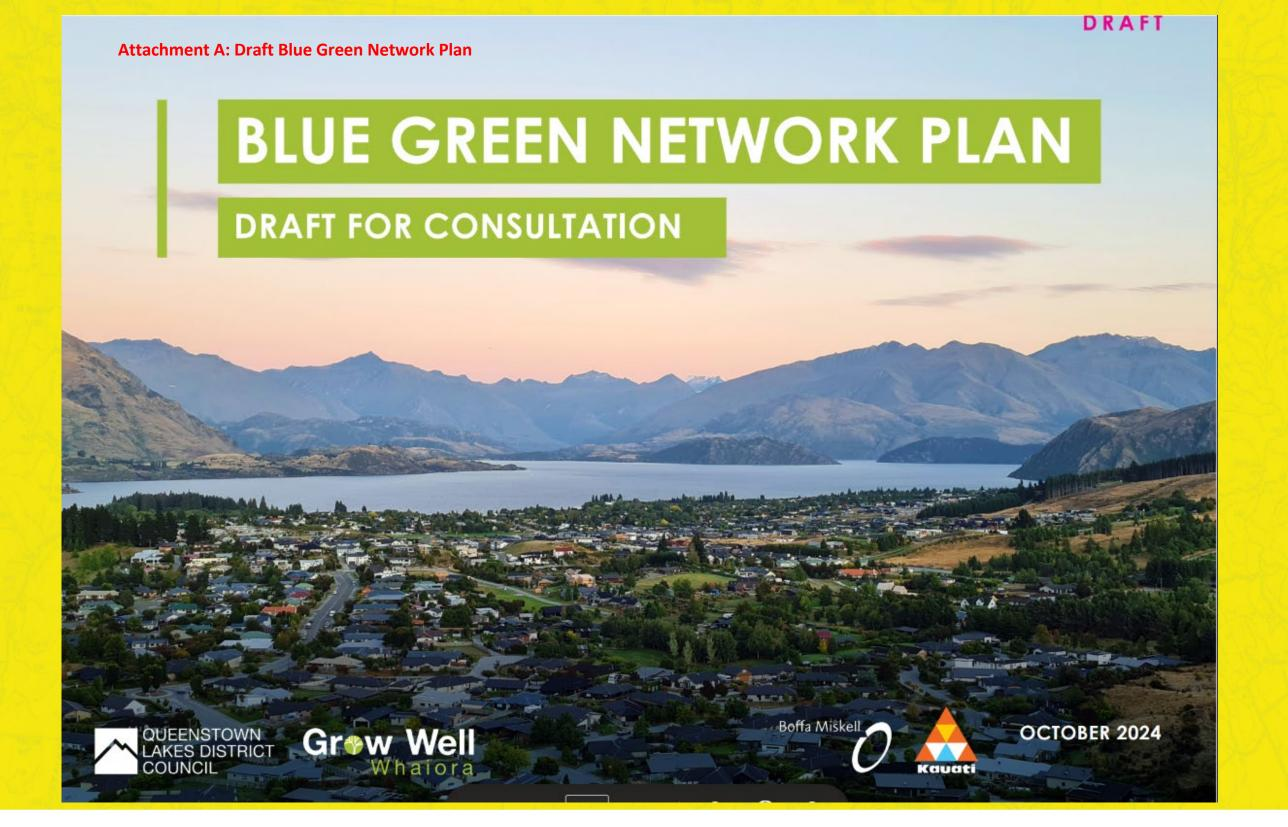
Title: GM Community Services

10 February 2025

#### **ATTACHMENTS:**


Α	Draft Blue Green Network Plan		
В	Presentation to the Wānaka Upper Clutha Community Board on the Blue Green		
	Network – July 2023 (for background reading)		
С	Presentation on the draft Blue Green Network Plan (to be presented on the day).		

Version: 2024-1





## KAI TAHU BLUE GREEN NETWORK




- Ki uta ki tai encompassing paradigm
- Different to values but related principles cultural constructs and associations
- QLDC Blue Green
   Network sits inside a Kāi
   Tahu paradigm



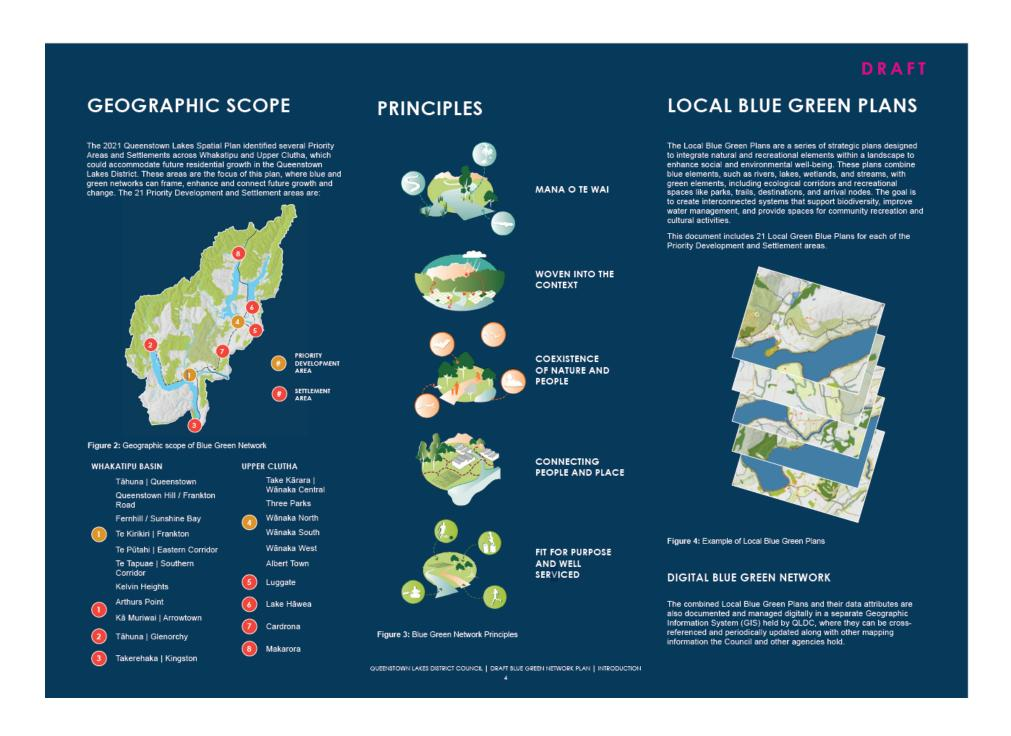
# How does the plan sit in a Kāi Tahu Space?

- Partnership approach through wānanga
- Outcome: Kāi Tahu Blue Green Network report
- Key elements:
  - Ki Uta Ki Tai
  - Filling the gaps
  - Outcome delivery
  - Collaboration
- Acknowledging and valuing different paradigms





# What does the BGN Plan do?



- Strategic Long Term Framework
- Defines and identifies key BGN features
- Identifies
   opportunities for
   protecting and
   integrating BGN
   features into
   planning and
   development of
   districts urban areas
   and settlements
- Emphasises importance of preserving the Wai

## Blue Green Network COMPONENTS



### **BLUE NETWORK**

- 1 Lakes Foreshores Bays
- 2 Rivers Streams Creeks
- 3 Wetlands
- 4 Green Infrastructure

### **GREEN NETWORK**

- 5 Natural and Scenic Reserves
- 6 Ecological Corridors

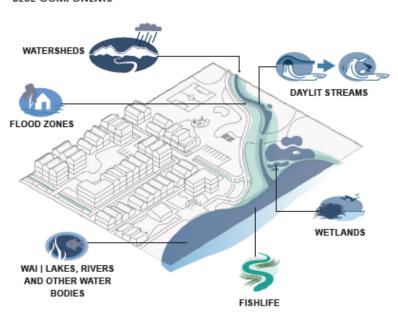
### **COMMUNITY NETWORK**

- Parks and Open Spaces
- 8 Tracks and Trails
- 9 Streets and Civic Spaces



# How to plan for within development

#### BLUE COMPONENTS



#### **GREEN COMPONENTS**



#### COMMUNITY COMPONENTS



### **BLUE NETWORK**

Lakes Foreshores Bays Rivers Streams Creeks Wetlands Green Infrastructure

### **GREEN NETWORK**

Natural and Scenic Reserves Ecological Corridors

### **COMMUNITY NETWORK**

Parks and Open Spaces
Tracks and Trails
Streets and Civic Spaces



## **PRINCIPLES**



ALIGNMENT TO KĀI TAHU VALUES						
MAURI KI UTA KI TAI	KI UTA KI TAI	RAKATIRATAKA AHIKĀ ROA KAITIAKITAKA	WHANAUKATAKA ACCESS			
		MAHINGA KAI				



# WHAKATIPU BASIN





# **UPPER CLUTHA**

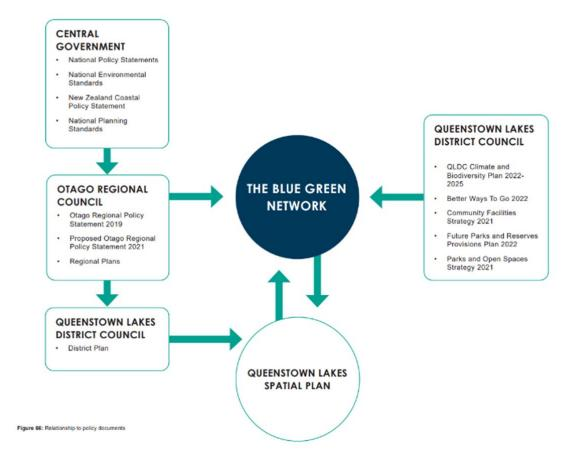




# Implementation Approach









 Develop and implement the suite of outcome delivery mechanisms to assist with the implementation connecting the strategic intent to outcomes on the ground.



ID	PROJECTS	DESCRIPTION
	Grow Well Whajora Spatial Plan Gen 2.0 / Future Development Strategy	Integrate BGN Plan values and principles and high-level Local Blue Green Plan projects and opportunities into the Spatial Plan to provide greater statutory weight. Ensure the Future Development Strategy considers Local Blue Green Plans in urban form relationships and capacity calculations.
	QLDC Structure Plans	Integrate BGN Plan values and principles and refine future projects and opportunities from the Local Blue Green Plans into Priority Area and Settlement structure plans.
	QLDC Development Contributions Policy (DC Policy)	Review the DC Policy, Contributing Area Maps and QLDC Asset Schedules to integrate BGN Plan values and principles and fund Local Blue Green Plan projects and opportunities as part managing residential, commercial, and industrial growth.
	QLDC Parks and Open Spaces Strategy 2021	Align any proposed revision of the Parks and Open Spaces Strategy with the BGN Plan, including a review and update the parks and open spaces typologies and associated definitions.
	QLDC Future Parks and Reserve Provisions Plan 2022	Align any proposed revision of the Future Parks and Reserve Provisions Plan with the BGN Plan, including proactively identifying suitable locations for various open space typologies for early greenfield investment or seeking opportunities to fill of gaps within existing urban areas.
	QLDC Asset Management Plan 202X	Align any proposed revision of the QLDC Asset Management Plan with the BGN Plan, to integrate BGN Plan projects and update and refine Local Blue Green Plan projects and opportunities.
	QLDC Community Facilities Strategy 2021	Align any proposed revision of the Community Facilities Strategy with the BGN Plan, including managing the interrelated networks, functions, and activities to optimise co-location opportunities.
	W2G Better Ways to Go 2022	Align any proposed revision of the Better Ways to Go mode shift plan with the BGN Plan to address gaps in the trail network and consider potential mutual benefits from integrating transport and open space planning.
	QLDC Reserve Management Plans	Integrate BGN Plan values and principles and refine Local Blue Green Plan projects and opportunities as part of reviewing relevant reserve management plans.
	ORC / QLDC Annual and Long Term Plans	Seek operational funding for services to progress the BGN Plan recommendations and for capital funding to deliver Local Blue Green Plan infrastructure projects, as part of the Regional and District's Annual and Long Term Plans.
	QLDC District Plan	When implementing the District Plan, particularly through plan changes and subdivision consents, ensure plan and developers or landowners are delivering the Blue Green Network.
	Mana Whenua-led Assessments	QLDC allocate time and resources to enable Kāj Tahu to undertake mana whenua led assessments to further test the mechanisms and processes to inform a final version of the Kāj Tahu Blue Green Network.
	Kāi Tahu Tree and Planting Guide	QLDC collaborate with Kāi Tahu to develop policy guidance including operating policy to support the planting of tree and plant species that enhance Kāi Tahu outcomes including urban enhancement and ecological restoration sites
	Waterways Mapping	Map all the waterways in the <u>District</u> to inform a catchment-based approach, such as Wai <u>Whakaata</u> .
	Kāj Tahu Strategic Work Programme	QLDC collaborate with Kāi Tahu to confirm a strategic work programme that supports testing the Kāi Tahu Blue Green Network at priority sites. Possible sites for initial testing include:  1. Horne Creek  2. Wai Whakaata (catchment scale)  3. Te Tapuae   Southern Corridor Structure Plan
	Mahinga Kai Implementation Plans	QLDC collaborate with Kāi Tahu to create Mahinga kai implementation plans to restore Kāi Tahu connections, associations, and practices.
	QLDC Subdivision Code of Practice	



# **Next Steps**

- Full Council Workshop
- CSC Meeting to recommend to Council adopt Final Draft
- Comms Plan how to use the BGN Plan
- Community consultation
- Present feedback to
  - Kāi Tahu
  - Grow Well Whaiora Steering Group
  - Full Council
- Make Changes
- Final BG Network Plan adopted
- Implement Outcome Delivery Mechanisms



# QLDC Blue Green Network Plan

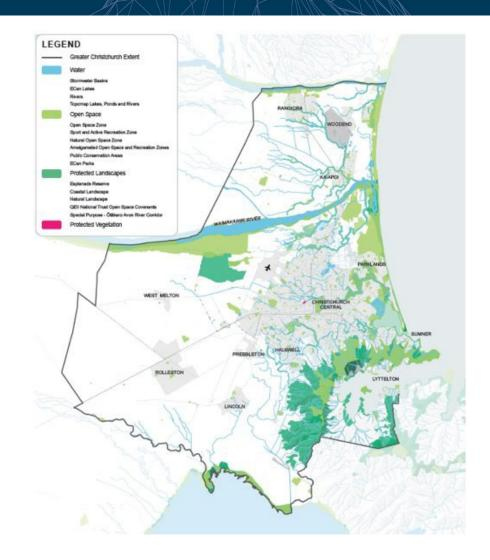




### What is a Blue Green Network?



- > The Blue-Green Network is the grouping of all the parks, open spaces, connections, and accessible waterways that deliver a variety of educational, recreational, ecological, cultural, landscape and health benefits.
- > The Blue Green Network will set out the level of provision of open space and connections needed in each community to deliver a sustainable quality open space network.
- > It will respond to the anticipated growth and provide the community with access to a range of recreational, social, cultural, and environmental experiences.

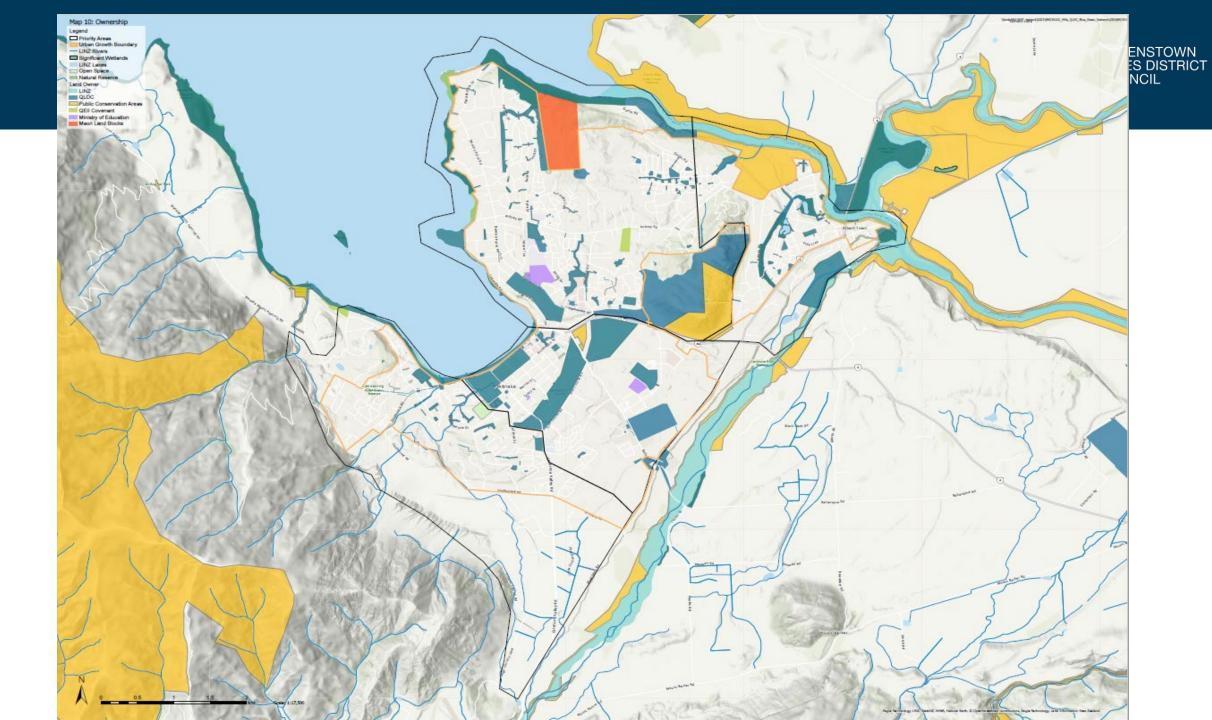


## Why are we doing this?




- > Provide a framework for a wellconnected, diverse, and inclusive network of open spaces and blue networks.
- > To create **sustainable**, **resilient**, **and liveable urban environments** that benefit both **people and nature**.
- > Enhance the quality of life, provide recreational opportunities, preserve natural resources, promote community identity, and foster social equity within a community.
- > To guide the **development**, **management**, **and utilisation** of the blue green network and used to **determine and prioritise spending**.





## How does this align with other QLDC plans?





Grow Well | Whaiora GOAL **HAUORA AUMANGEA** WHAKAUKU WELLBEING RESILIENCE SUSTAINABILITY Decisions about growth Ensuring communities Programmes and recognise social. and visitors are resilient activities are delivered PRINCIPLES economic, environmental to shocks of the future. according to sustainable and cultural including adapting to development principles climate change and work towards zero considerations emissions CONSOLIDATED APPROACH AND SPATIAL ELEMENTS: Illustrate how and where the area will grow Public Well-designed Consolidated A sustainable A diverse growth and transport, tourism neighbourhoods more housing walking and that provide where system OUTCOMES choice cycling is for everyday veryone the preferred in thrive needs option for daily travel STRATEGIES to achieve the outcomes

# Spatial Plan Relationships



### Delivering the Spatial Plan

Delivering the Spatial Plan will require coordination and collaboration between the Partners, and will build on the process used to develop this Spatial Plan.

The Outerstown Lakes Partnership will develop a draft joint work programme to advance the priority essential.

An implementation plan will be developed that sets out responsibilities and smeltrames for pervenny the

and underted in 202

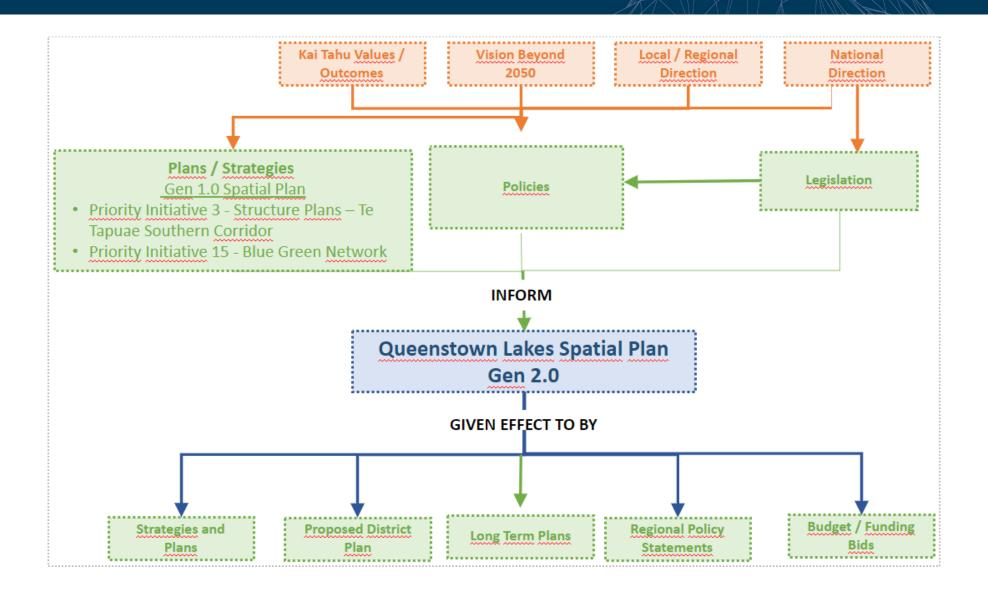


3. Undertake structure plans for future urban areas identified in the Spatial Plan, including identifying infrastructure triggers needed to enable and sequence new growth areas. Ensure the development of future urban areas prioritise the delivery of affordable housing options.

15. Develop open space network plans to deliver the Blue-Green Networks.


## Spatial Plan Relationships





### Blue Green Network Programme







### Engagement



#### QLDC BLUE GREEN NETWORK - OVERVIEW OF PROPOSED ENGAGEMENT ACTIVITIES

June - August 2023

#### **EARLY ENGAGEMENT**

To work with project partners to establish vision and objectives, and to understand their issues aspirations, and priorities for the Whakatipu and Upper Clutha Blue Green Network

Hui with Ngai Tahu Environmental Entities: Hui with Aukaha and Te Ao Marama Incorporated (TAMI) to discuss project goals, outcomes and proposed engagement activities

Site Visits: to priority areas and settlements, in conjunction with QLDC client group and key staff – to better understand specific local issues and opportunities, undertake a quality assessment including photographic documentation of the existing context

Wānanga I: Meeting with Aukaha and TAMI to review and test information gathered, discuss gap analysis and scope vision.

Project Partner Workshop: to collectively establish project vision, objectives and principles, review and test gap analysis and identify future opportunities and aspirations. Workshop attendees include QLDC client group, Aukaha and Te Ao Marama Incorporated reps (on behalf of Mana Whenua) and reps from QLDC teams

July - September 2023

#### KEY STAKEHOLDER ENGAGEMENT

To test outcomes of early engagement with key stakeholders and understand their issues, aspirations and priorities for Whakatipu and Upper Clutha Blue Green Network

Meeting with key regional stakeholders test outcomes of early engagement and understand their priorities for Whakatipu and Upper Clutha Blue Green Network:

- Attendees to include:
- · Local Community Boards and Councillors
- Government Agencies e.g. DOC, LINZ, Otago Regional Council, Ministry of Housing and Urban Development, MOE

#### 1 x Whakatipu and 1 x Upper Clutha Participatory Design Workshops with local key stakeholders

Attendees to include:

- · Local Community Boards and Councillors
- Government Agencies e.g. DOC, LINZ, ORC, MOH, MOE
- Non-profit, community and sport and recreation organisations
- · Youth and schools
- · Environmental Groups
- · Community Associations
- Tourism entities
- · Aukaha and TAMI Reps

Wananga II: Meeting with Aukaha and TAMI to identify future development needs for a Blue Green Network, including any additional places or associations that are not within the priority areas to achieve protection and access to mahinga kai for mana whenua and protection of wahi tūpuna sites

Project Partner Workshop: to collectively review feedback from key stakeholder engagement and participatory design workshops and review draff open space network plan prior to Community Consultation October - November 2023

#### COMMUNITY ENGAGEMENT

To explain project drivers, technical data and emerging blue green network plan with wider community. Seek further feedback/input and provide people with the opportunity to ask questions and have their say

Potential Private developer consultation TBC

Online Social Pinpoint survey: Approved draft Community Open Space Networks plans circulated for community engagement for feedback.

Community Drop in Sessions TBC: Drop in session to receive feedback on approved draft Community Open Space Networks plans

Priority and Implementation Partner Workshop: Workshop with partners to:

- Review outcomes of community consultation, agree actions and future projects, responsibilities, timeframes and priorities.
- Peer review final plans and Future Projects chapter.

Hui: Hui via VC with Aukaha and TAMI to confirm final documents

FDS Coordination: Finalised Community Open Space Network Plans and supporting report issued to FDS team to incorporate into FDS project

IAP2 Level of Engagement:

COLLABORATE

INVOLVE

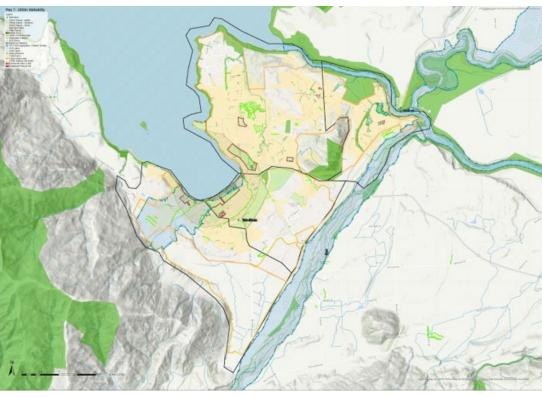
CONSULT

INFORM

# Community Open Space Network Plans



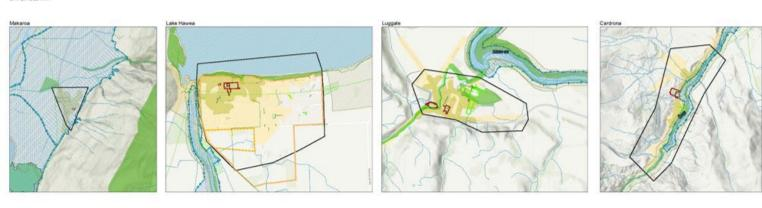


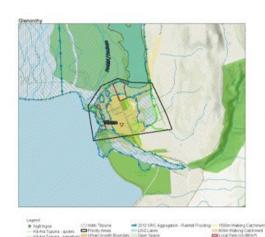


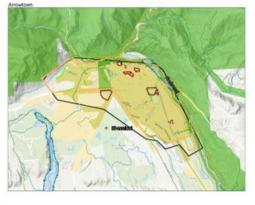
## Community Open Space Network Plans













# QUESTIONS?



